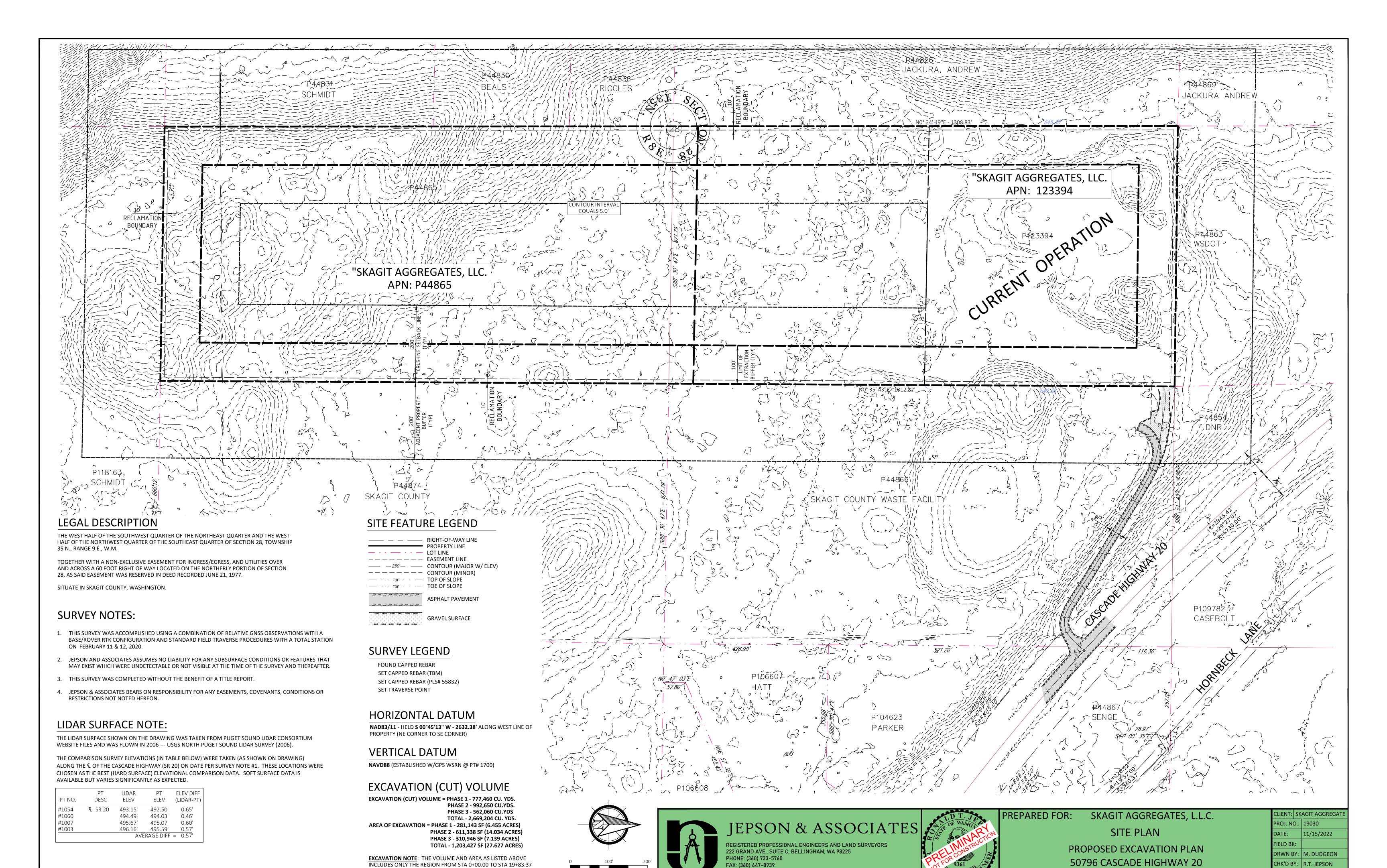
ROCKPORT RECLAMATION PLANS (SKAGIT CO. SUP) P44826 JACKURA, ANDREW "SKAGIT AGGREGATES, LLC. APN: 123394 "SKAGIT AGGREGATES, LLC. APN: P44865 P44874 SKAGIT COUNTY DRAWING LIST SHEET 1 COVER - VICINITY MAP SCC 14.16.440(8)(a)(i) SHEET 2 SITE PLAN Concrete SHEET 3 GIS ZONING MAP SHEET 4 SITE EXHIBIT (EAST ENTRY AREA) SHEET 5 PRE - MINING MAP / ASSESSORS PARCEL KEY SCC 14.16.440(8)(a)(ii) SHEET 6 RECLAMATION SEQUENCE MAP SCC 14.16.440(8)(a)(iii) SHEET 7 PHASE 1 FINAL RECLAMATION/GRADING SCC 14.16.440(8)(a)(iv) SHEET 8 PHASE 1 PROFILE & CROSS SECTIONS PROJECT SITE SHEET 9 PHASE 2 FINAL RECLAMATION/GRADING SCC 14.16.440(8)(A)(IV) SHEET 10 PHASE 2 PROFILE & CROSS SECTIONS port State Park ROCKPORT SHEET 11 PHASE 3 FINAL RECLAMATION/GRADING SCC 14.16.440(8)(A)(IV) PREPARED FOR: SKAGIT AGGREGATES, L.L.C. CLIENT: SKAGIT AGGREGAT SHEET 12 PHASE 3 PROFILE & CROSS SECTIONS JEPSON & ASSOCIATES ROJ. NO.: 19030 COVER - VICINITY MAP - SCC 14.16.440(8)(a)(i) 11/15/2022 LOCATION MAP - PROJECT SITE LAKE SHANNON QUADRANGLE SAUK MOUNTAIN QUADRANGLE WASHINGTON-SKAGIT COUNTY REGISTERED PROFESSIONAL ENGINEERS AND LAND SURVEYORS 222 GRAND AVE., SUITE C, BELLINGHAM, WA 98225 PHONE: (360) 733-5760 FAX: (360) 647-8939 IELD BK: SITE PLAN W/AERIAL, LOCATION MAP & DRAWING LIST 7.5 MINUTE SERIES 7.5 MINUTE SERIES DRWN BY: M. DUDGEON FINNEY PEAK QUADRANGLE ROCKPORT QUADRANGLE 50796 CASCADE HIGHWAY 20 CHK'D BY: R.T. JEPSON WASHINGTON-SKAGIT COUNTY WASHINGTON-SKAGIT COUNTY 7.5 MINUTE SERIES 7.5 MINUTE SERIES SKAGIT COUNTY, WASHINGTON 1 of 12 L:\UEPSON PROJECTS\2019\19030 - SKAGIT AGGREGATES - (ROCKPORT, 50796 SR20) - [PS]\03-SURV\C-DRAWINGS\1-CADD\EXISTING - 01-19030-EXCOND_PROPEXCAV - MDUDGEON - 11/15/2022 12:02:56 PM



SKAGIT COUNTY, WASHINGTON

2 of 12

EPSON PROJECTS\2019\19030 - SKAGIT AGGREGATES - (ROCKPORT, 50796 SR20) - [PS]\03-SURV\C-DRAWINGS\1-CADD\EXISTING - 01-19030-EXCOND_PROPEXCAV - MDUDGEON - 11/14/2022 4:31:44 PM



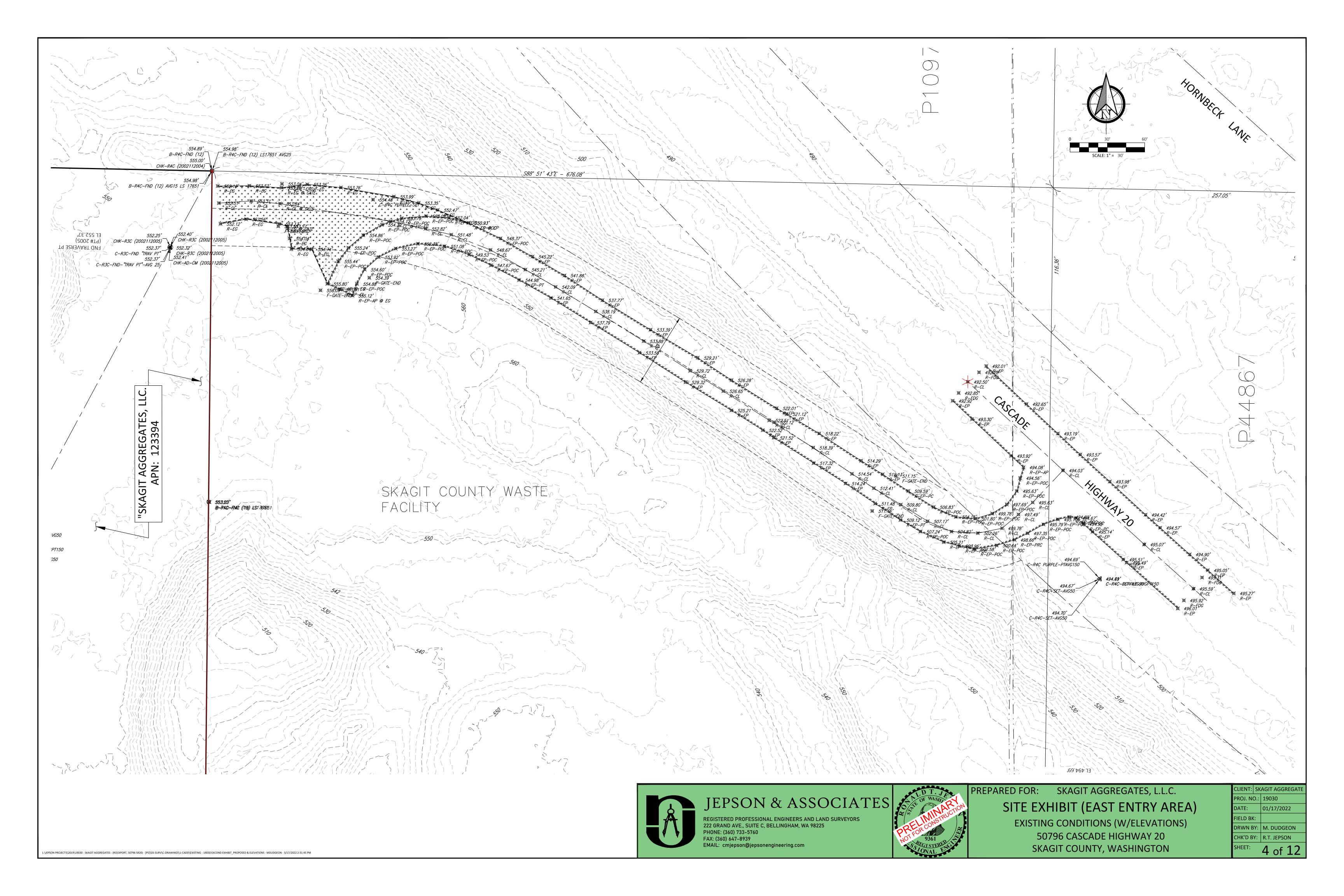


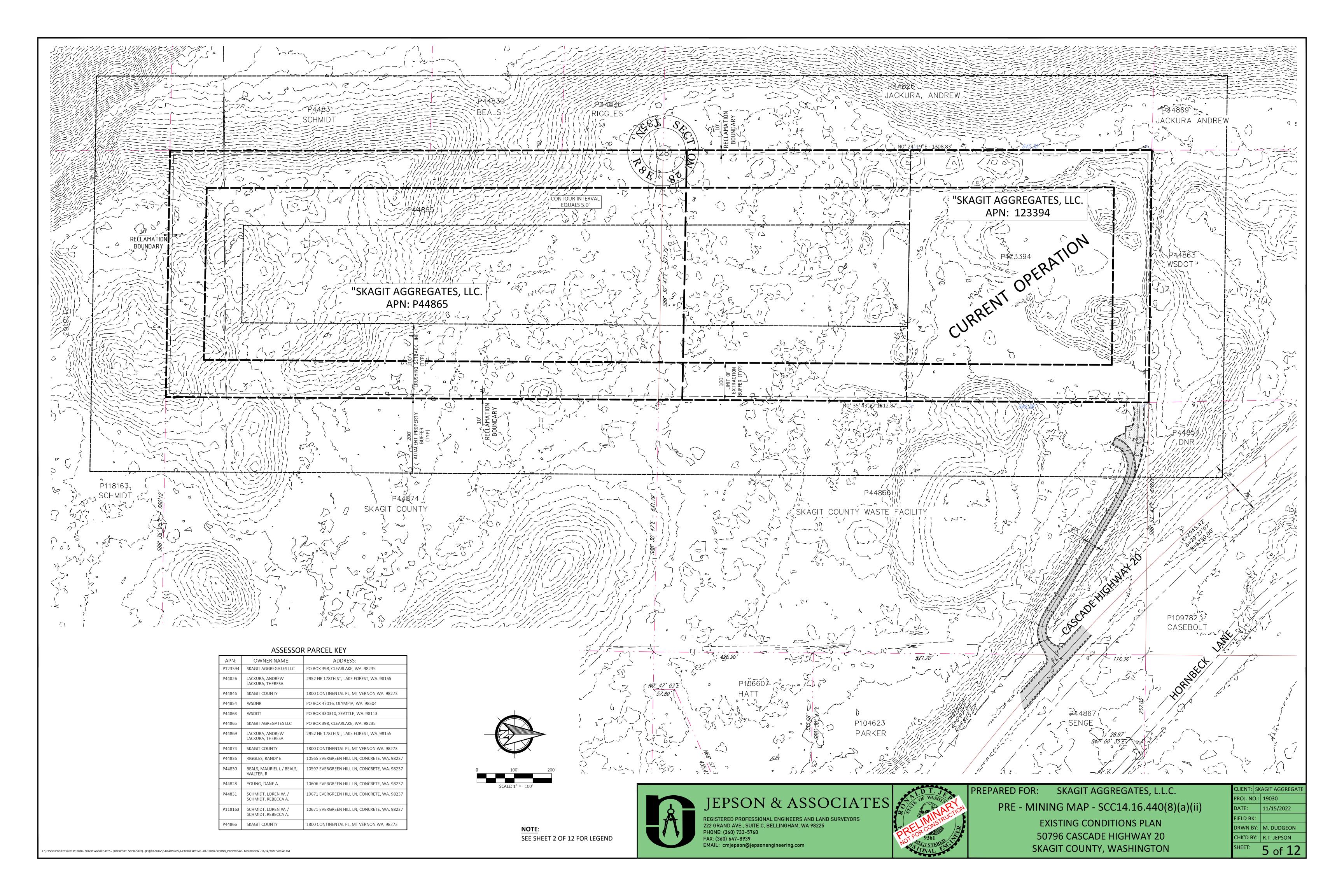


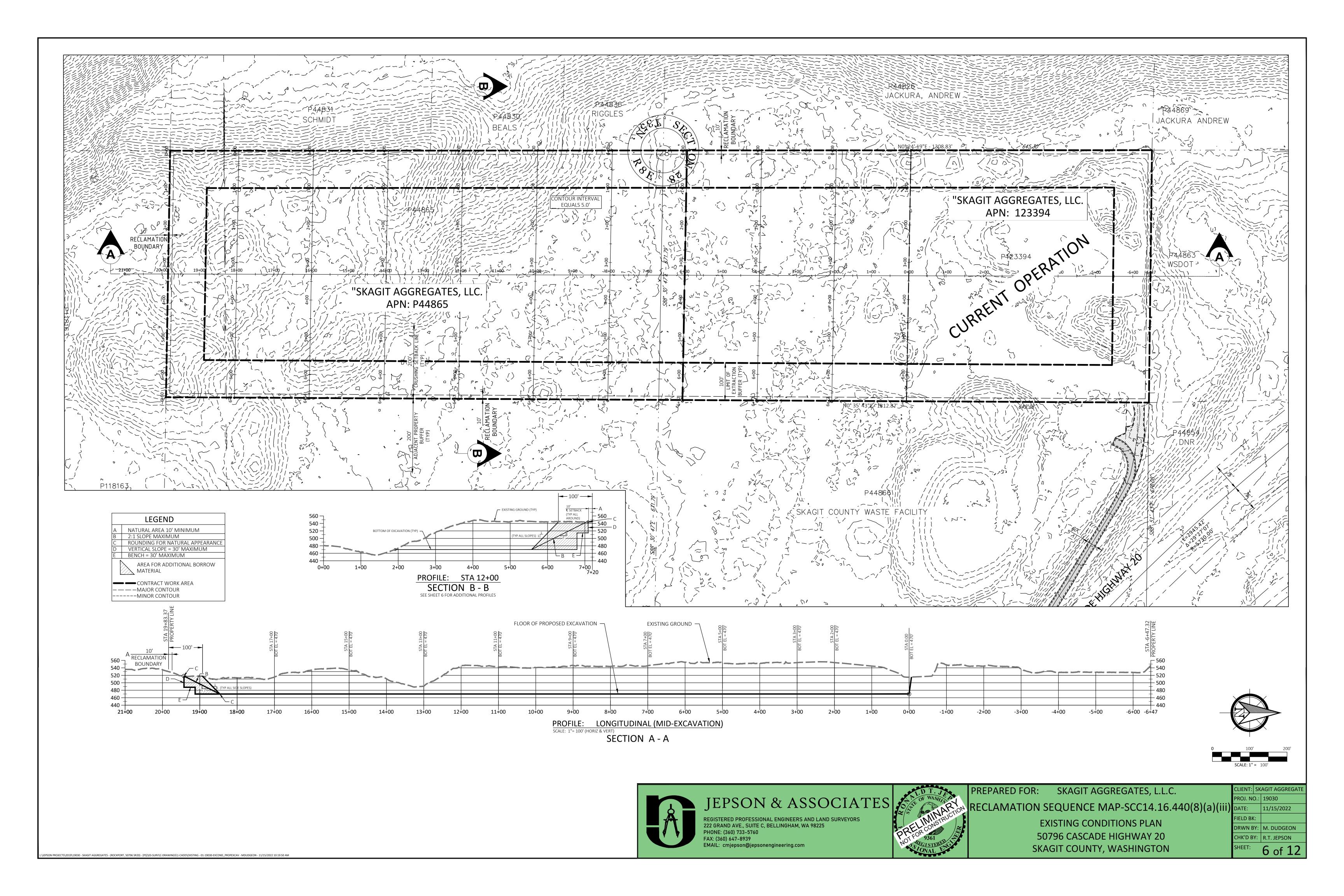
REPARED FOR: SKAGIT AGGREGATES, L.I GIS ZONING MAP

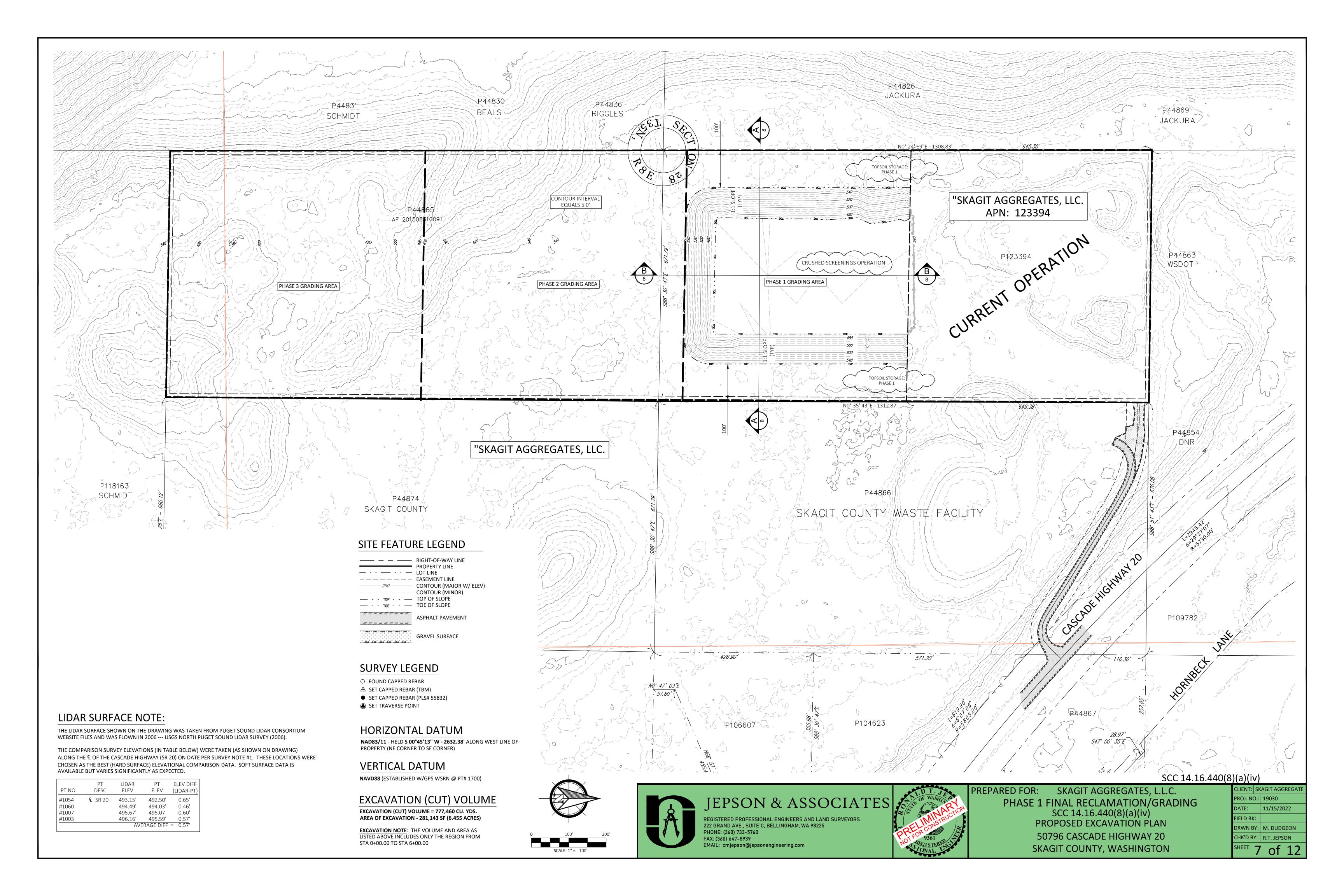
SITE PLAN W/AERIAL, LOCATION MAP & DRAWING LIST
50796 CASCADE HIGHWAY 20
SKAGIT COUNTY, WASHINGTON

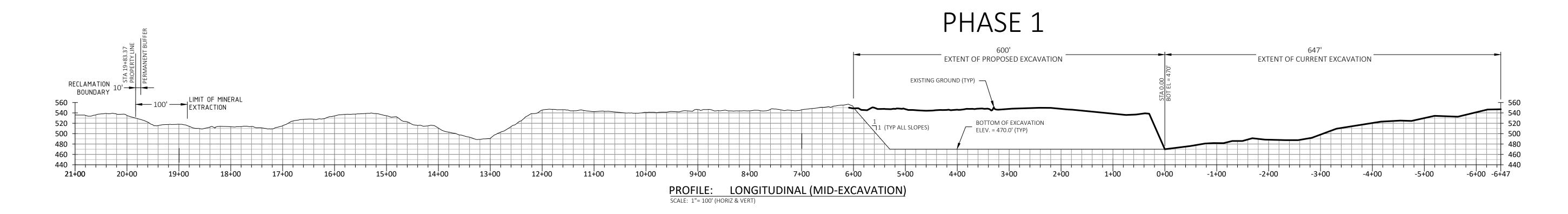
| CLIENT: | SK | AGIT AGGREGATE | |
|----------|-----|----------------|--|
| PROJ. NO | O.: | 19030 | |
| DATE: | | 11/15/2022 | |
| FIELD BK | :: | | |
| DRWN B | Y: | M. DUDGEON | |
| CHK'D B | Y: | R.T. JEPSON | |
| SHEET: | | 3 of 12 | |



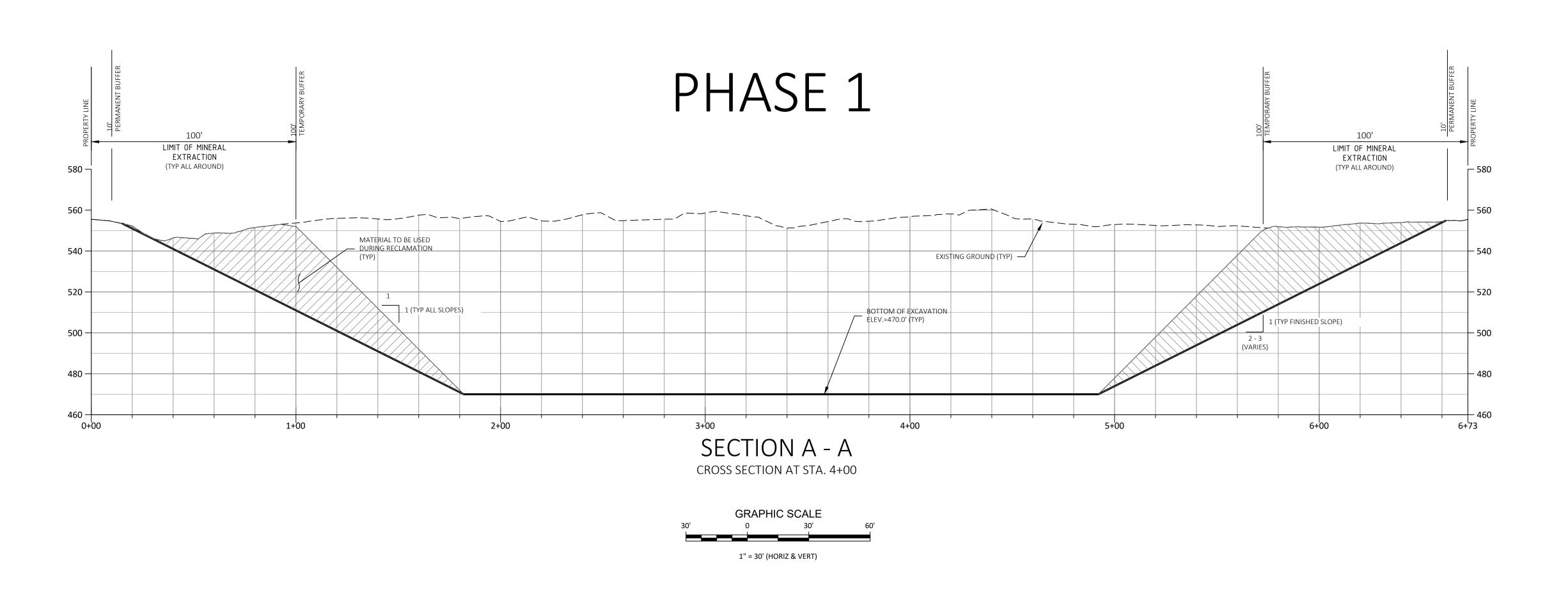













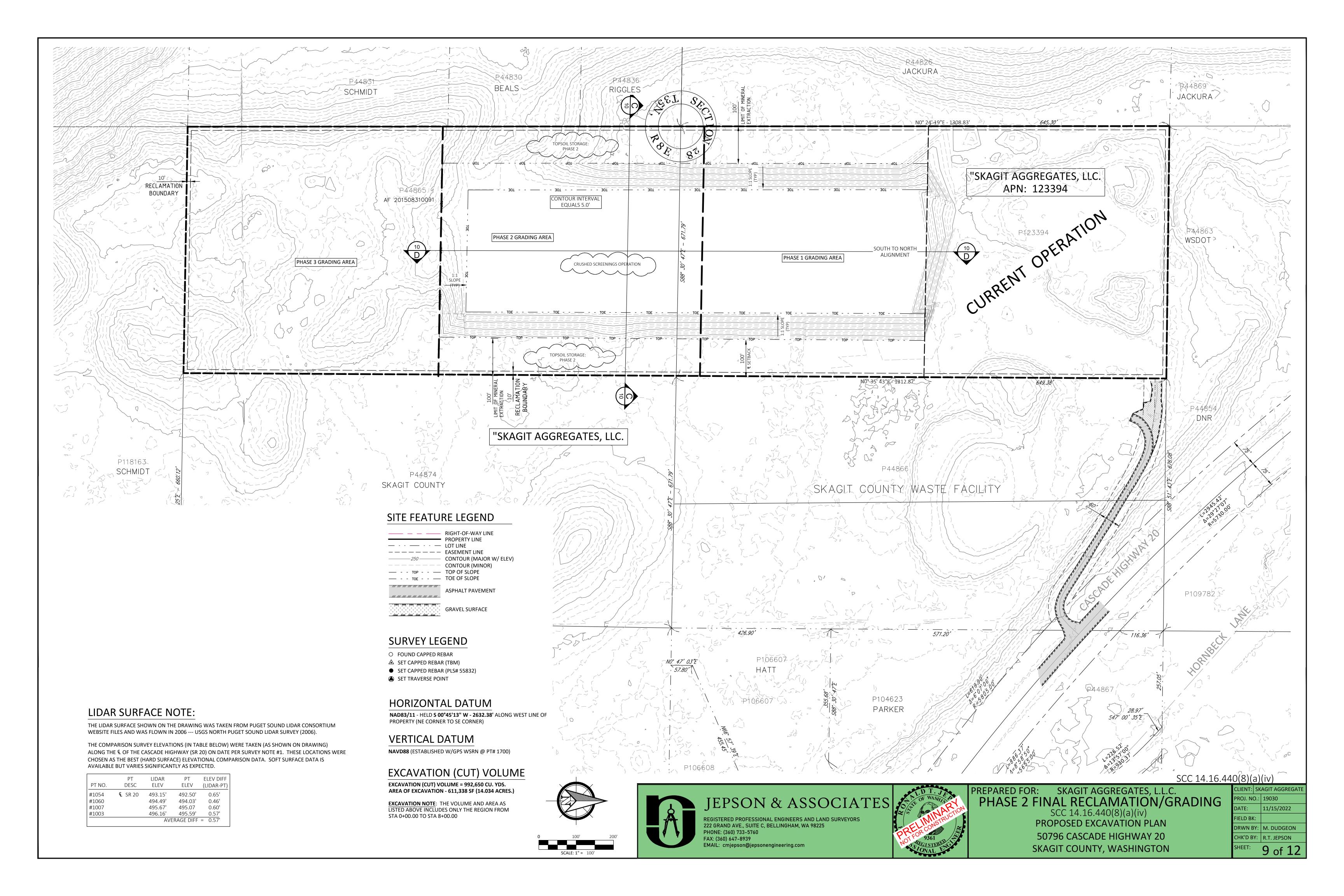


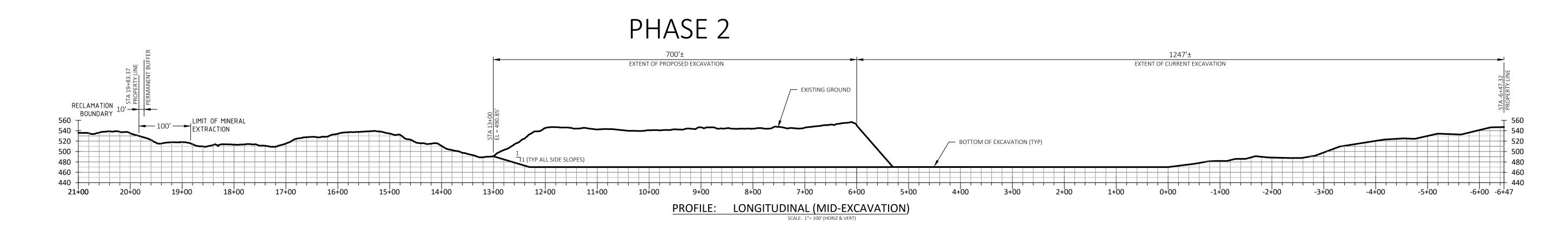


PREPARED FOR: SKAGIT AGGREGATES, L.L.C.
PHASE 1 CROSS SECTIONS

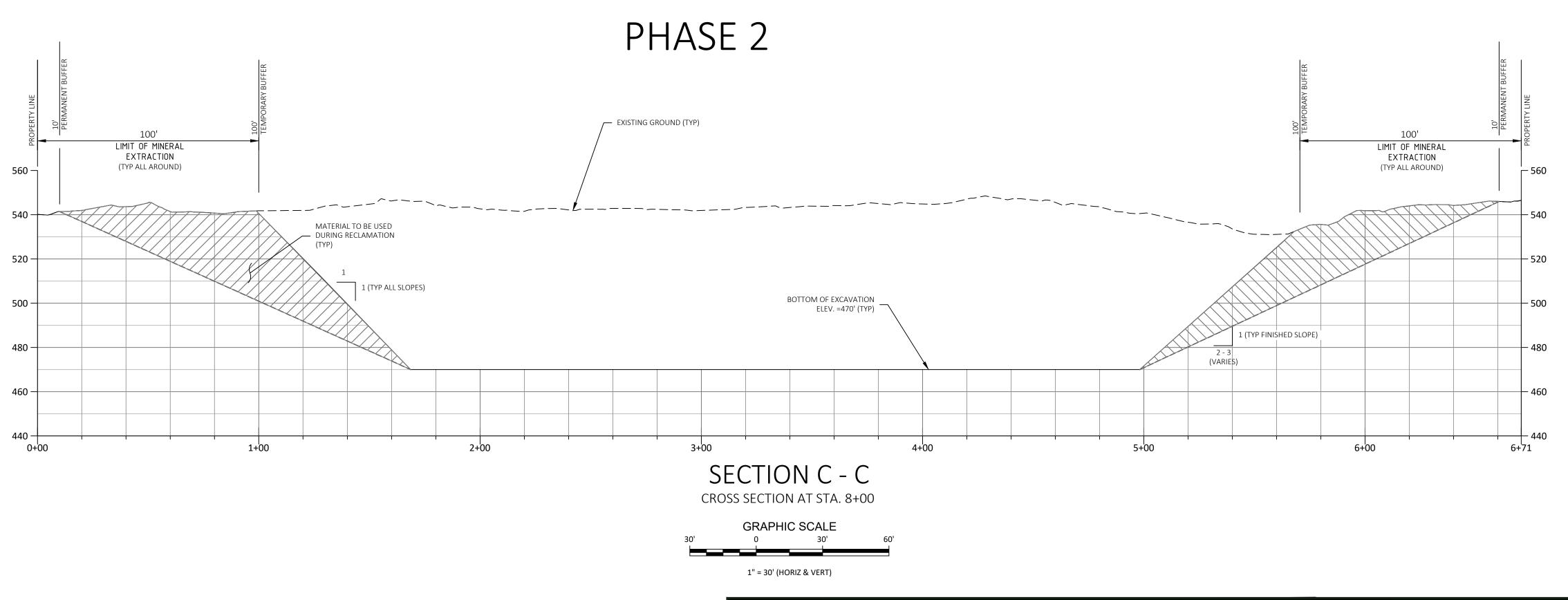
PROPOSED SURFACE 50796 CASCADE HIGHWAY 20 SKAGIT COUNTY, WASHINGTON

| CLIENT: SK | AGIT AGGREGATE |
|------------|----------------|
| PROJ. NO.: | 19030 |
| DATE: | 11/15/2022 |
| FIELD BK: | |
| DRWN BY: | M. DUDGEON |
| CHK'D BY: | R.T. JEPSON |
| SHEET: 8 | of 12 |







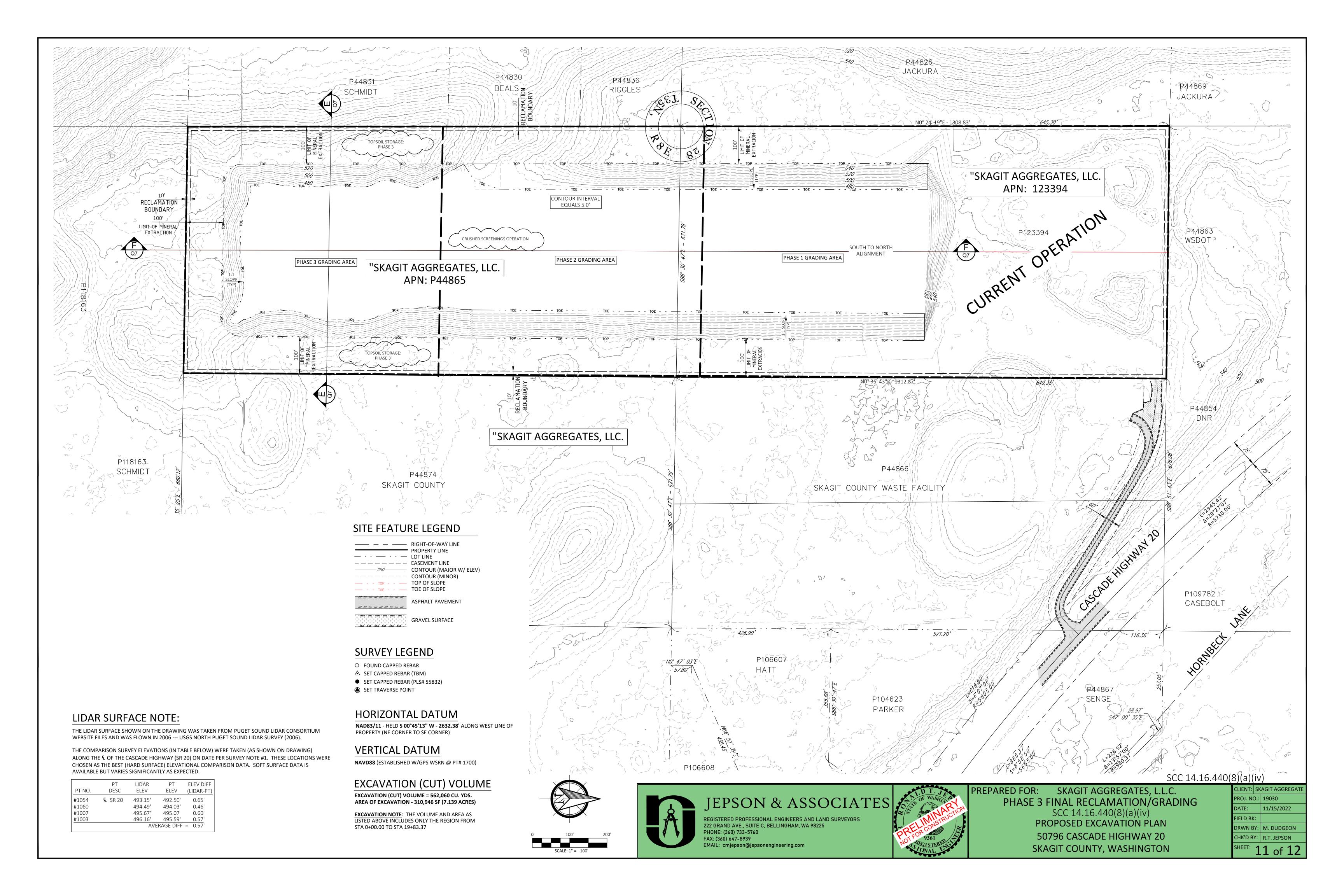




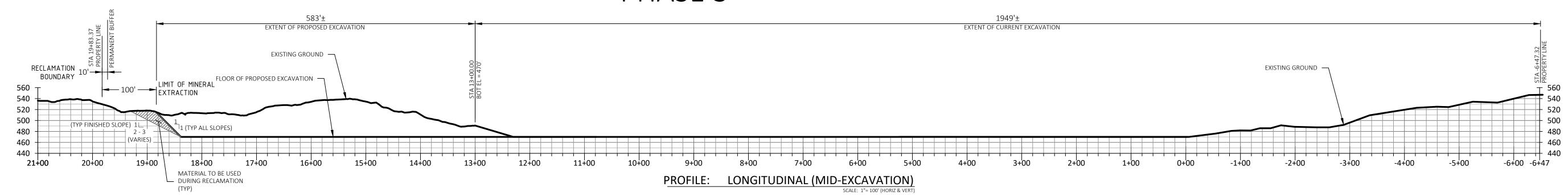


SKAGIT COUNTY, WASHINGTON

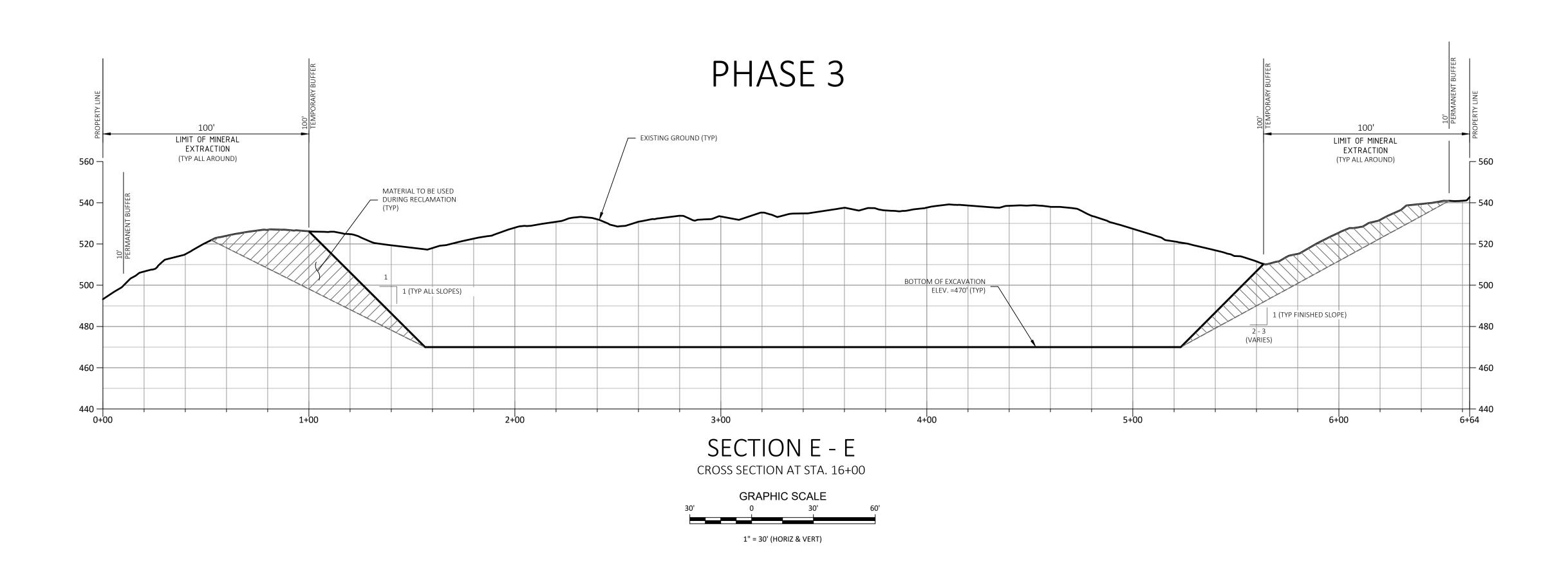
| CLIENT: S | KAGIT AGGREGATE |
|-----------|-----------------|
| PROJ. NO. | 19030 |
| DATE: | 11/15/2022 |
| FIELD BK: | |
| DRWN BY: | M. DUDGEON |
| CHK'D BY: | R.T. JEPSON |
| SHEET: | 0 of 12 |








SECTION F - F







PREPARED FOR: SKAGIT AGGREGATES, L.L.C.
PHASE 3 CROSS SECTIONS

PROPOSED SURFACE 50796 CASCADE HIGHWAY 20 SKAGIT COUNTY, WASHINGTON

| CLIENT: SH | (AGIT AGGREGATE |
|------------|-----------------|
| PROJ. NO.: | 19030 |
| DATE: | 11/15/2022 |
| FIELD BK: | |
| DRWN BY: | M. DUDGEON |
| CHK'D BY: | R.T. JEPSON |
| SHEET: 1 | 2 of 12 |